

Territorial concept

Conglomeration of the Nokoué Lake

15

DJEGAN-DAHC

14

Urban development schema

OUANDO

0

8

LAGUNE DE PORTO-NOVO

LIAISONS ROUTIERES

LIAISONS FLUVIALES

> REGARDS SUR LA VILLE

GARES ROUTIERES

EQUIPEMENTS PREMIERS

ET EQUIPEMENTS SECONDAIRES

ESPACES VERTS

AGRICULTURE

MARCHE

ō

HOUINM

PORTO-NOVO

6

HOUINT

0

DJREGBE

13 

١

۱

FOUN FOUN

## Nokoué Area

0

Workshop

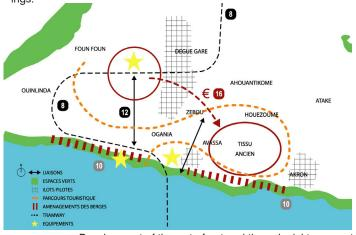
Location:

Mission:

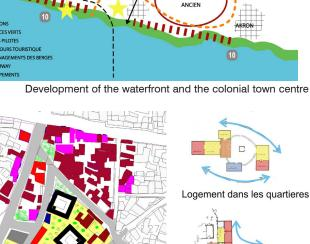
Planning time: Client:

Surface: Agglomeration

In the near future, the agglomeration of Nokoué, composed of the cities of Porto Novo, Cotonou, Seme Kpodji, Abomey-Calavi and Ouidah, representing between 2 and 3 million inhabitants, will play an vital role across the Gulf of Guinea. The repartition of the roles between the cities of the agglomeration should be based on complementarities and not on competition. For the capital of Porto-Novo, it is necessary to improve the connection to the national transport network, to diversify the offer of urban transport and to support the economic development. The urban expansion must be reduced in the north by creating a green belt and concentrated in the southern part of the town. The centre of the city must be revaluated though the thoughtful use of the land resources, the design the waterfront and the densification in the former colonial part around the existing buildings.







Urban study

City of Porto-Novo, Benin

Porto-Novo, Benin Programme: Organising the development of the city

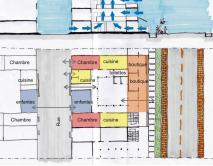
Participant expert

Planning fees BT: -

Completion: 2005







Valorisation and modernisation of the historic centre

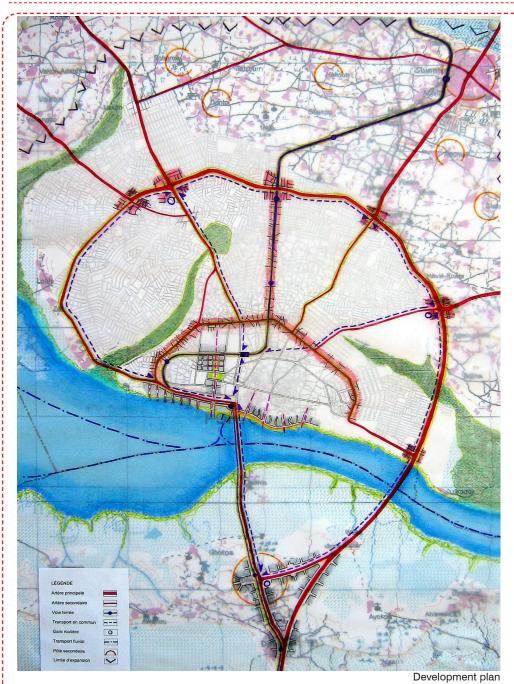
\_\_\_\_\_

## PORTO-NOVO CAPITAL - BENIN Int. workshop of planning and urban design - Porto-Novo 2005

Team with C. Rouy, C. Malfitano, JA. Doumenc, JC. Zimé, B.







An integrated overall development plan

The proposed general plan aim to orient the development of Porto-Novo towards a compact city. Improving the innercity mobility, upgrading the public spaces, reconquer the essential green corridors, limiting the urban sprawl and bridging the lagoon towards the pacific ocean.

## **Publications**



Presentation of the office :

Published in the book « Artisans des Territoires de demain - Palmarès des jeunes urbanistes 2007», Publisher Parenthèses, 2008, ISBN 978-2-86364-200-9



Presentation of the office :

Published in the article «Le Lauréats du Palmarès des Jeunes Urbanistes», magazine «Le Moniteur» n°5424, 9 november 2007, page 62